

Joining Forces 2016, Stavanger 2<sup>nd</sup> and 3<sup>rd</sup> of February 2016

## **Exploration research at SINTEF Petroleum**

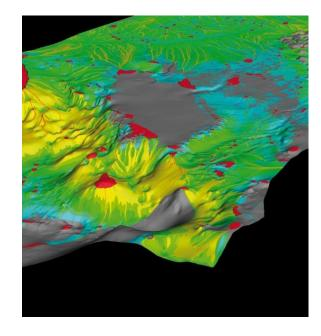
Ane Lothe

Research Manager, Basin Modelling Group



### **Overview**

- Short about SINTEF
- Basin Modelling key software and ongoing projects
- Geophysical methods- key software and ongoing projects
- Shallow Drilling Database







## SINTEF is the largest independent research organisation in Scandinavia

- Leading expertise in the natural sciences and technology, environment, health and social science
- 2100 employees from 70 countries
- Annual sales of NOK 3 billion (EUR 400 mill) customers in more than 60 countries
- A non-commercial research foundation with subsidiaries





Technology for a better society

# A multidisciplinary research organisation with international top level expertise in specific fields

#### Departments:

- Drilling and Well
- Formation Physics
- Exploration and Reservoir Technology

Basin Modelling, Reservoir and Geophysics Group

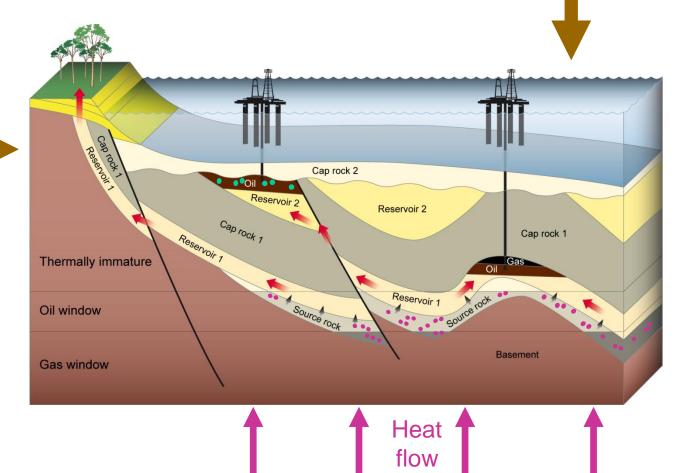
Wellstream Technology





## **Basin / petroleum systems modelling**

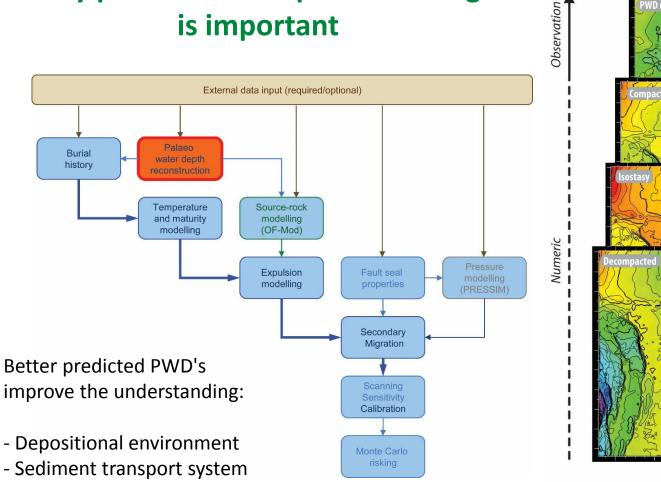
Development and application of mathematical models for intra-basinal processes on geological time scales



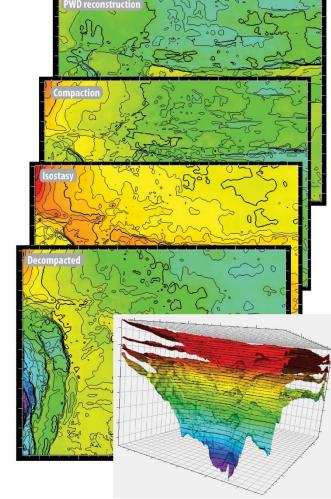
Pressure Biodegradation Secondary migration Primary migration HC generation Organic facies Palaeo waterdepth

**Burial** 

### Why paleo water depth modelling is important




- Distribution of source rocks
- Migration of hydrocarbons





#### Technology for a better society

# A new tool to reconstruct and calibrate palaeo-water depth (PWD)







Main responsible:

**Benjamin Emmel** 



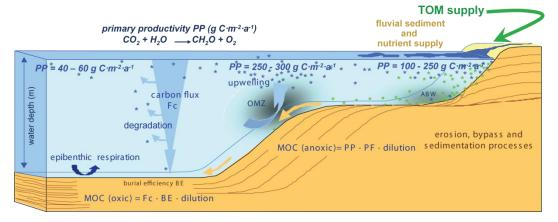
Software development project Duration: 2015–2018

### **OF-Mod**

**OF-Mod = O**rganic **F**acies **Mod**el: calculates the original distribution of organic matter in a source rock. This can be used as input in basin modelling studies.

**Importance**: the quality of a source rock determines how much and what type of oil or gas can be generated.

**How**: OF-Mod is a process-based model. This means that models the processes which caused a source rock to be deposited. This helps in frontier areas where there is very little data available.

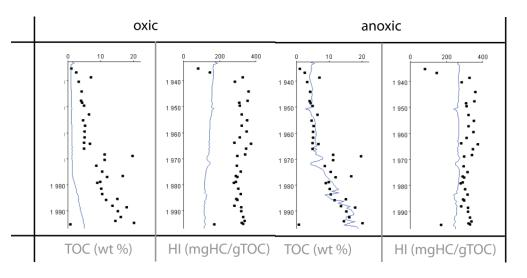


Processes included in OF-Mod




## High resolution source rock modelling

- Vertical and lateral variation essential for petroleum system modelling
- Validated on well data




• Quick tool, therefore easy to test different scenarios quickly

Hydrogen Index



Total organic carbon





## **OF-Mod recent and current projects**

2014 Modelling the Jurassic Hekkingen Formation, Barents Sea. Partner: Migris
2014 Industrialization of OF-Mod. Partners: ConocoPhillips, ENI, Petrobras
2014 2-day workshop MSc students at Newcastle University
2014-2015 Modelling source rocks offshore Brazil. Partner: SINTEF do Brasil
2014-2016 Modelling three Cretaceous source rocks in the Colombian Eastern Cordillera.
Partners: Ecopetrol, Newcastle University
2015 Modelling two formations in the Barents Sea. Partner: ENI
2015 three MSc students finished their MSc
research using OF-Mod.
Partner: Newcastle University

Main responsible:

Gerben de Jager





Earlier OF-Mod case study locations

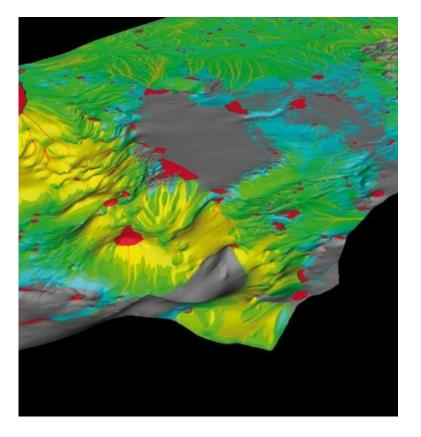
Impact of Cenozoic structural development and glacial erosion on gas expansion, hydraulic fracturing and leakage in the Western Barents Sea

- The structural development in the Western Barents Sea during the Cenozoic (66-0 Ma) is complex with multiple erosion events and glaciations
- Study effects on top seal and possible hydrocarbon leakage
- PhD student: Krzysztof Zieba
- 2012-2015 research project for ENI

Main responsible:

Arnt Grøver

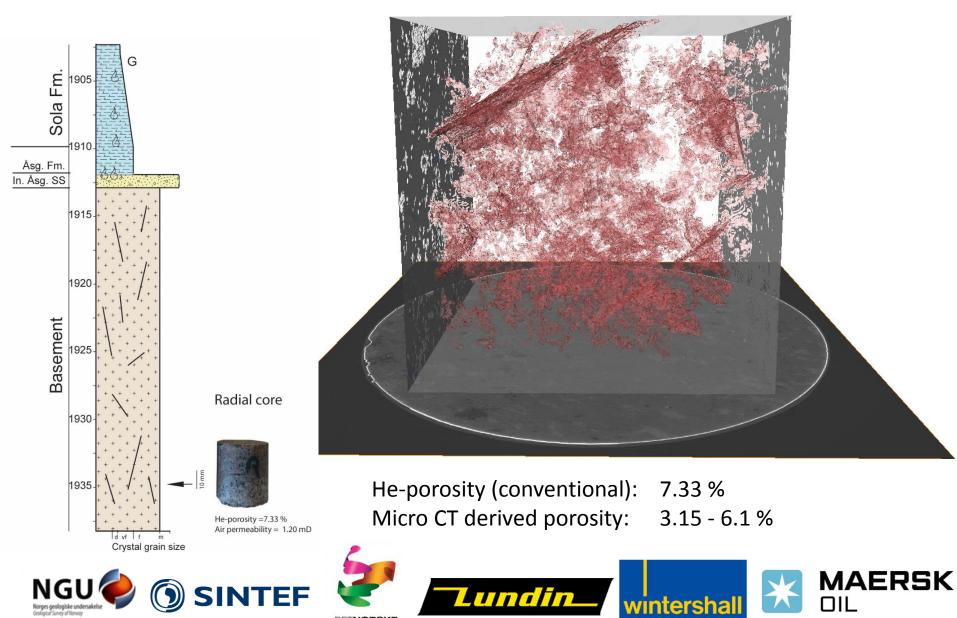




## **BASE** – fluid flow along weathered and fractured basement

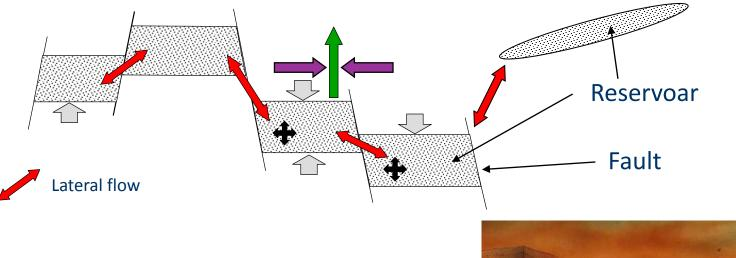
Porosity – conventional and micro CT image analysis

#### 2013-2017



DETNORSKE

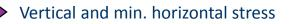


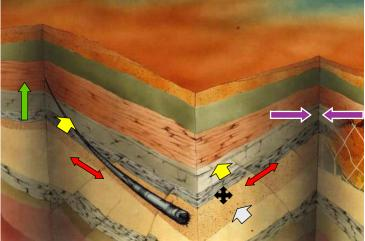


Shale compaction

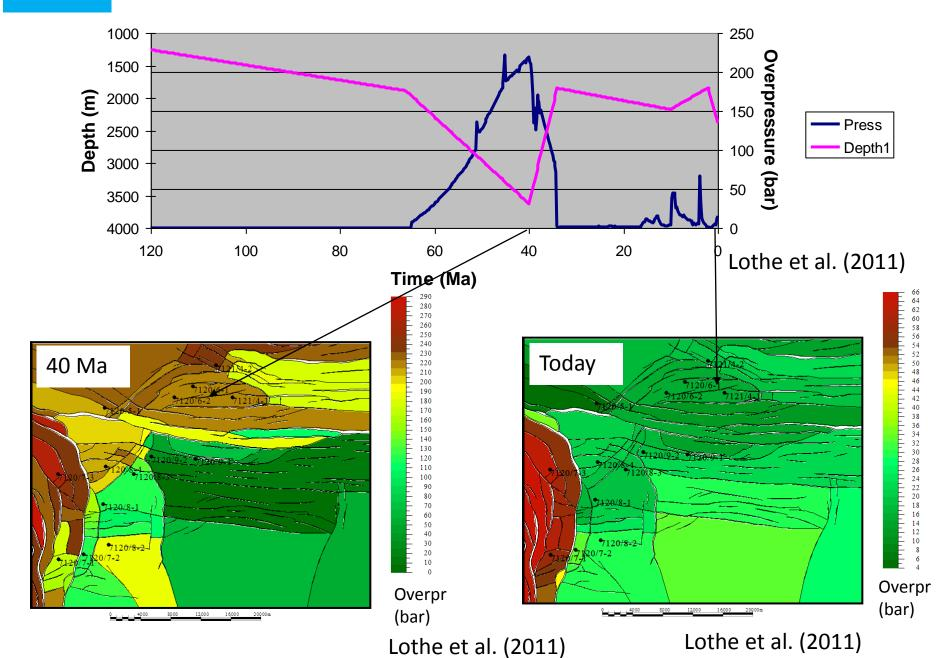
Quartz cementation

Hydraulic leakage





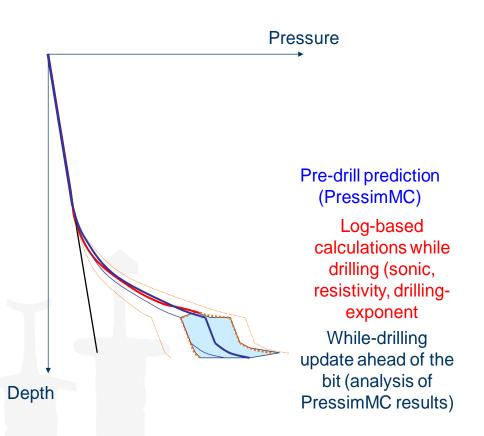
Pressim models all processes for pressure generation and dissipation – unique features related to modelling of 3D fluid flow **Cell 65 Stø Formation** 



## "Pressure Ahead"

Reduced uncertainties in overpressure and drilling window prediction ahead of the bit

- Three years; from 2016-2018
- Total budget is 17,5 mill NOK, where part is financed from the DrillWell Centre (Statoil, Det Norske, Wintershall, ConocoPhillips and Lundin) and from NFR
- Lead by SINTEF Petroleum in collaboration with IRIS, NTNU and Ecole des Ponts, Paris-Tech
- One PhD student











## Geophysical imaging methods at SINTEF Petroleum

The geophysics group has since decades been developing and applying advanced imaging methods for exploration and monitoring

#### Current state-of-the-art methods:

- Seismic wave propagation (3D viscoacoustic/elastic modelling w. anisotropy using TIGER)
- Seismic inversion (ray-based tomography and 2D/3D Full Waveform Inversion)
- 1D and 3D EM inversion
- Joint Inversion (of seismic, EM, magnetic, and gravity data)
- AVO/OptAVO

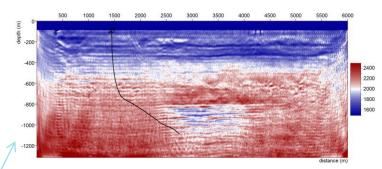
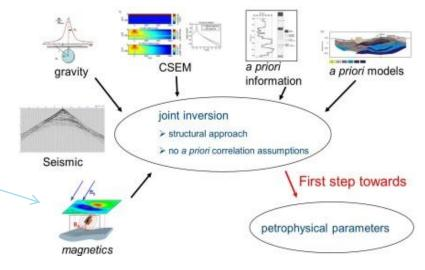


Figure: High-resolution velocity map of subsurface at Sleipner obtained using FWI



#### Figure: Joint inversion framework



## Examples of recent and on-going work

- Analysis of spatial uncertainties in tomographic velocity images (KPN uniCQue and industry projects)
- Joint Inversion (KPN and industry projects)
  - Structural seismic/gravity/magnetic/CSEM joint inversion applied to sub-salt and subbasalt
- High-resolution seismic imaging (BIGCCS)
- CSEM developments
- optAVO project (industry project)
- Seismic while drilling (application of FWI and EM for deep directional resistivity)

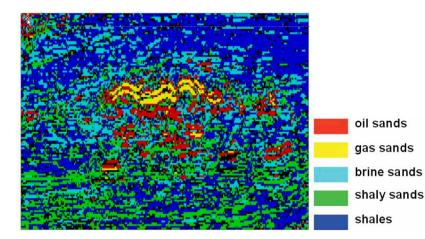


Figure: AVO classification

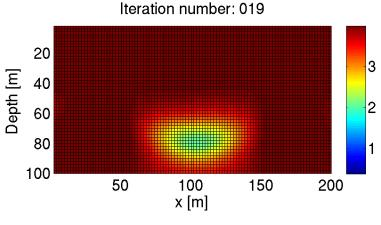
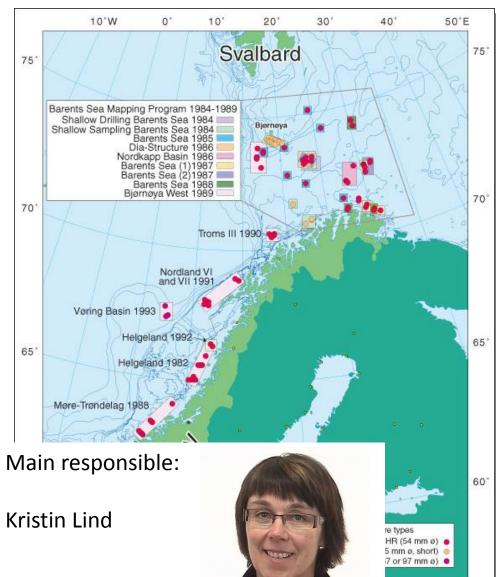


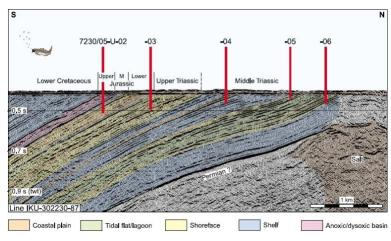
Figure: CSEM inversion (resistivity imaging)



Contact: Peder Eliasson, +47 47369732


## **Stratigraphic Drilling Database**





- wireline logging
- full analysis of cores
- stratigraphic correlation
- facies interpretation
- diagenesis & provenance
- source-rock potential, migrated hydrocarbons

#### About 7 km of core from >90 sites.



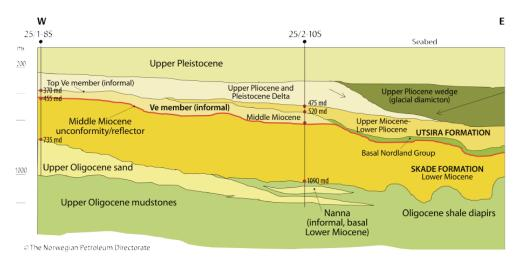
## GlaciStore bid: Joint drilling programme

International cross-boundary initiative towards a climate motivated drilling operation in the North Sea

• CO<sub>2</sub> storage

SINTEF

• Quaternary glacial history



**Contact: Maria Barrio** 







UNIVERSITETET I BERGEN









#### **Technology for a better society** 19

## Thank you!

Man