Petroleum Geosciences Department of Petroleum Engineering

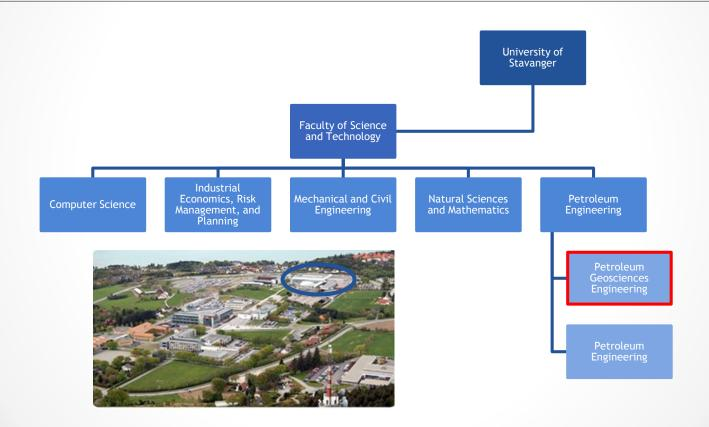
Research projects

University of Stavanger uis.no

2/4/2016



Petroleum Geosciences Engineering





Faculty: An International Community






Research areas

- Regional to reservoir scale studies: subsurface interpretation
- Provenance and reservoir quality
- Geophysics
- Geomodeling
- Structural modeling
- Integration between geosciences and engineering



Laboratories

- > 80 workstations with access to software and data (e.g. Petrobank)
- LiDAR and drones
- Microscopes
- Thin section, mineral separation, etc.
- X-ray diffraction





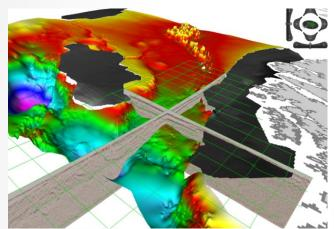




Lower Cretaceous Basin Studies in the Arctic (LoCrA)

Alejandro Escalona. UNIS PI: Snorre Olaussen
UiS and UNIS in cooperation with UTIG, UiO, UiB, UiT, MSU, GEUS, UCPH





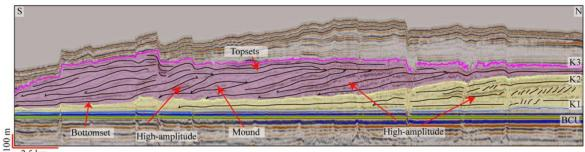
Main project goal: to improve the basin configuration and fill of the Lower Cretaceous basins in the high Arctic as input to predict coarse-grained siliciclastic wedges as plays on the Norwegian Continental Shelf.

The project was promoted via FORCE in 2012. It now has 21 industry sponsors.

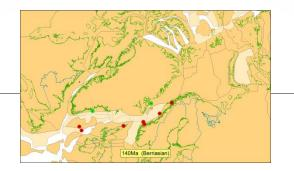


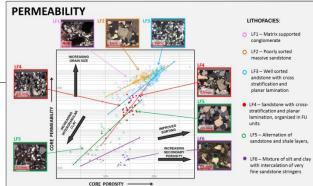


http://locra.ux.uis.no/




LoCrA

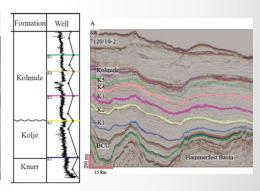




Activities:

- Plate tectonics
- Biostratigraphy
- Provenance
- Regional interpretation
- Reservoir scale
- Outcrop analogues









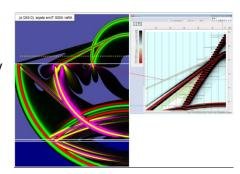
The Low Frequency Project Escalona, Weibull, and Brown UiS, UH, U. d'Avignon, LMA

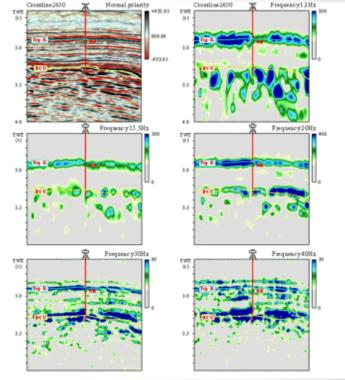


Project goal: to improve our knowledge from the mathematical, physical, numerical, and applied points of view on how the low frequency content of industry 3D seismic reflection data can be used as a hydrocarbon indicator for exploration and production purposes

3 industry sponsors

http://lowfreq.ux.uis.no/





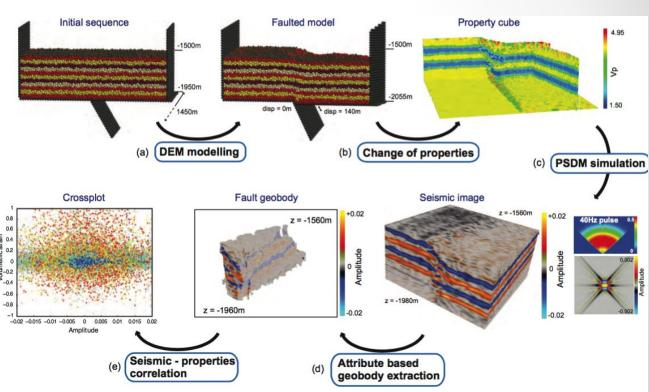


Seismic Imaging of Fault Zones Botter and Cardozo UiS, NORSAR, U. Barcelona, UiB, ffA

Main project goal: to study fault-related deformation and its impact on seismic, as well as seismic acquisition and processing parameters, to image fault zones.

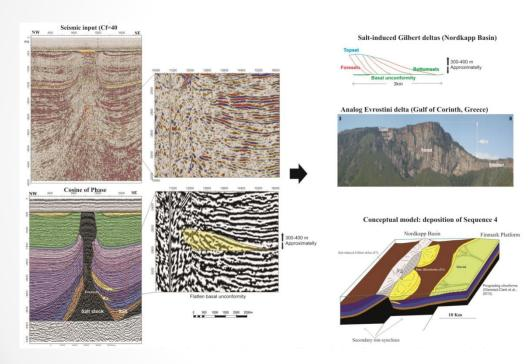
Ongoing NFR project

Looking for sponsors for a second phase





Impact of salt movement on the Triassic Nordkapp Basin Cardozo and Escalona



Main project goal: to understand the impact of salt evolution on the Triassic in the Nordkapp Basin

KD PhD

Looking for industry sponsors to support field activities or collaborate with data







Norwegian Barents Sea multi-well QEMSCAN (QS1) stratigraphy/provenance/engineering/drilling study C. Augustsson, A. Escalona, H. Hodne, P. Nadeau, T. Puntervold, S. Strand

Project goals: Train Engineers & Geoscientists to create an integrated multiwell database, characterize basin-fill geohistory, tectonic evolution, provenance and drilling records for key Barents Sea/NSC wells, develop wellsite support for cutting analysis to increase drilling efficiency, safety and environmental performance.


Partners: FEI, Heavy Mineral Research Associates/University of Aberdeen, Arkadia GeoScience AS, & Well Logging Services candidates, NPD-Well cuttings/cores.

Seeking support for Analytical facilities, Research assistants, MSc/PhD projects, 10-20 candidate wells, 5-10k samples. See poster & project link:

http://force.org/en/IE/Project-groups/Projects---Improved-Exploration---overview/



Report Formats: Drilling Components Mineralogy, Facies & Petrophysics



Arkadia GeoScience AS .\

GeoSolutions for our changing world . .

UiS OS1 Consortiun Partners: FEI. Arkadia GeoScience AS **Heavy Minerals Research Associates** University of Aberdeen

Contact information:

Skule Strand: skule.strand@uis.no Paul Nadeau: paul.h.Nadeau@uis.no +47 95700970

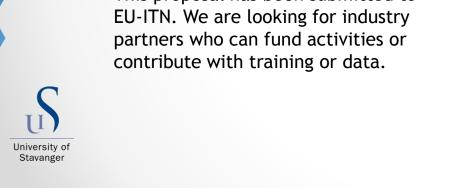


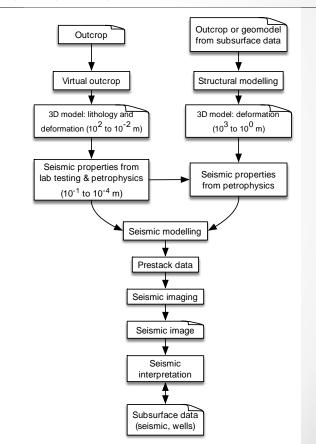
Subsurface Fault Imaging Training - SURFIT: Iacopini, Cardozo U. Aberdeen, NORSAR, UiS, U. Barcelona, Uppsala U.,

CIPR, U. Roma, U. Tel Aviv, ffA, MVE, UiO

Aim: Improve our capacity to image subsurface fault-related deformation and train professionals skilled in innovative technologies that enable subsurface fault structure imaging, visualization and interpretation beyond the current state-ofart.

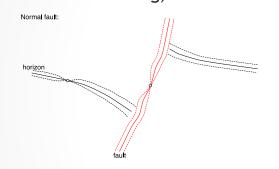
This proposal has been submitted to

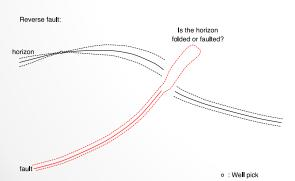


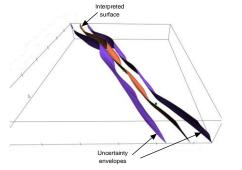


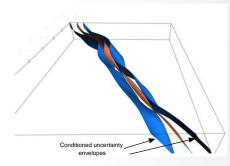
Quantifying uncertainty through structural modeling: Cardozo UiS, NR, U. Nancy

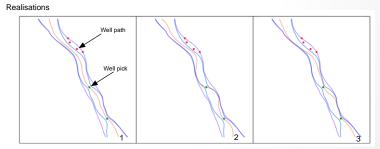
Aim: Develop a functional tool in Havana to quantify structural uncertainty by combining uncertainty modeling (horizons and faults) and structural modeling (optimized inverse kinematic modeling).











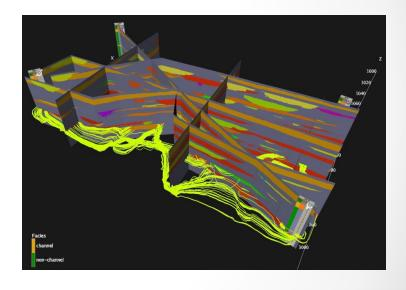
To be submitted to Petromaks on September. Looking for sponsors



RM3D: Reservoir Modelling: *Description Dynamics Decision* Townsend, Cardozo, Escalona

Main project goal: to establish a UiS research consortium in geologically-focused reservoir modeling (RM3D). The main focus will be on all aspects of reservoir-scale geology that impact hydrocarbon recovery, using integrated multi-disciplinary approaches and developing efficient workflows.

Seeking industry support for PhDs and establishing a new research expertise






Ecosystem services: Value and uncertainty Bingham, Karssenberg UiS, Utrecht Univ.

Main project goal: to model the value of ecosystem services on a global scale for onshore and offshore ecosystems, to evaluate uncertainty using error propagation, and to investigate scenarios including hazardous events (e.g. oil spills, flooding) and specific environments (e.g. deltas, watersheds, forests)

Currently, a PhD project of Bingham

Seek industry support for continued research





Thank you for your attention!

